Atmos. Chem. Phys. Discuss., 9, 14529–14570, 2009 www.atmos-chem-phys-discuss.net/9/14529/2009/ © Author(s) 2009. This work is distributed under the Creative Commons Attribution 3.0 License.



This discussion paper is/has been under review for the journal *Atmospheric Chemistry and Physics (ACP)*. Please refer to the corresponding final paper in *ACP* if available.

# Effect of biomass burning on marine stratocumulus clouds off the California coast

J. Brioude<sup>1,2</sup>, O. R. Cooper<sup>1,2</sup>, G. Feingold<sup>1,2</sup>, M. Trainer<sup>1</sup>, S. R. Freitas<sup>3</sup>, D. Kowal<sup>4</sup>, J.K. Ayers<sup>5</sup>, E. Prins<sup>6</sup>, P. Minnis<sup>7</sup>, S. A. McKeen<sup>1,2</sup>, G. J. Frost<sup>1,2</sup>, and E.-Y. Hsie<sup>1,2</sup>

<sup>1</sup>Cooperative Institute for Research in Environmental Sciences, University of Colorado, Boulder, Colorado, USA <sup>2</sup>Chemical Sciences Division, Earth System Research Lab., NOAA, Boulder, Colorado, USA

<sup>3</sup>Center for Weather Forecasting and Climate Studies, INPE, Cachoeira Paulista, Brazil

<sup>4</sup>National Geophysical Data Center, NESDIS, NOAA, USA

<sup>5</sup>Science Systems and Applications Incorporated, Hampton Virginia, USA

<sup>6</sup>UW-Madison SSEC/CIMSS – Consultant, Grass Valley, CA, USA

<sup>7</sup>NASA Langley Research Center, Hampton, Virginia, USA

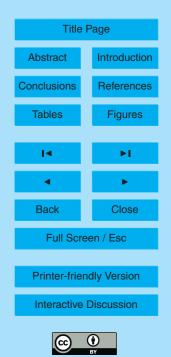
Received: 29 May 2009 - Accepted: 26 June 2009 - Published: 3 July 2009

Correspondence to: J. Brioude (jerome.brioude@noaa.gov)

Published by Copernicus Publications on behalf of the European Geosciences Union.

9, 14529–14570, 2009 Effect of biomass burning on marine stratocumulus clouds J. Brioude et al.

ACPD



# Abstract

Aerosol-cloud interactions are considered to be one of the most important and least known forcings in the climate system. Biomass burning aerosols are of special interest due to their radiative impact (direct and indirect effect) and their potential to increase
 <sup>5</sup> in the future due to climate change. Combining data from Geostationary Operational Environmental Satellite (GOES) and MODerate-resolution Imaging Spectroradiometer (MODIS) with passive tracers from the FLEXPART Lagrangian Particle Dispersion Model, the impact of biomass burning on marine stratocumulus clouds has been examined in June and July of 2006–2008 off the California coast. Using a continental tracer, the indirect effect of biomass burning aerosols has been isolated by comparing the average cloud fraction and cloud albedo for different meteorological situations, and for clean versus polluted (in terms of biomass burning) continental air masses. Within a 500 km-wide band along the coast of California, biomass burning aerosols, which tend to reside above the marine boundary layer, increased the cloud fraction by 0.143,

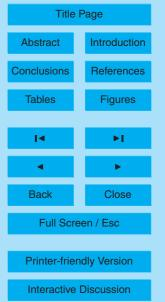
and the cloud albedo by 0.038. The combined effect is an indirect radiative forcing of -7.45% (cooling effect) on average, with a bias due to meteorology of +0.89%. Further away from the coast, the biomass burning aerosols, which are located within the boundary layer, reduce the cloud fraction by 0.023 and the cloud albedo by 0.006, resulting in an indirect radiative forcing of +1.33% (warming effect) with a bias of +0.49%.
These results underscore the dual role that absorbing aerosols play in cloud radiative forcing.

# 1 Introduction

25

Aerosol-cloud interactions are considered to be one of the most important and least known forcings in the climate system (IPCC, 2007). Some aerosols act as cloud condensation nuclei, determining the cloud droplet number concentration, and modifying

cloud optical properties by increasing cloud albedo (first indirect effect). Contradictory





**ACPD** 

9, 14529–14570, 2009

Effect of biomass burning on marine stratocumulus clouds

results have been found regarding their impact on cloud lifetime (Rosenfeld and Woodley, 1999; Khain et al., 2001; Jiang et al., 2006) and precipitation (Andreae et al., 2004; Koren et al., 2005; Jin et al., 2005; Rosenfeld, 2005) (second indirect effect).

Due to their radiative impact on the Earth's energy budget and the possibility that their global mean burden will increase in the future (Westerling et al., 2006), biomass burning (BB) aerosols have become a concern for the prospect of climate change. Depending on the nature of the burned biomass and the burning conditions, BB aerosols have varying capacities for absorbing and reflecting incident solar radiation (direct effect). According to the IPCC (2007), BB aerosols have a direct radiative forcing of +0.03±0.12 Wm<sup>-2</sup> globally.

Converting visible light to thermal energy, absorbing aerosols can warm air masses and increase static stability, or reduce relative humidity. Therefore, they induce a reduction or an increase of cloud cover and cloud albedo, depending on the vertical distribution of the aerosols within or above the clouds (semi-direct effect; Johnson et al., 2004; Feingold et al., 2005), and reduce rainfall (Hoffman et al., 2002; Freitas et

al., 2005).

15

Using a global circulation model, Lohmann and Feichter (2001) compared the magnitude of all these competing effects and found that the semi-direct effect can be important locally, despite the fact that indirect effects dominate globally.

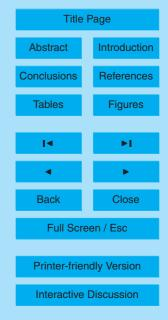
Published results on the indirect effect emphasize both positive or negative impacts on cloud cover and cloud albedo, depending on aerosol type, aerosol vertical distribution relative to the cloud, and the natural variability of cloud properties. A better understanding requires techniques that can combine accurate aerosol and cloud property parameters over an extended period of time to distinguish the impact of aerosols from the natural cloud variability.

Marine stratocumulus clouds are known to be an important factor in the climate system (Medeiros et al., 2008). On average, they cover about 29% of the globe annually (Klein and Hartmann, 1993). They reflect much more sunlight than the underlying ocean, and radiate at nearly the same temperature as the ocean surface. Their net

# **ACPD**

9, 14529–14570, 2009

#### Effect of biomass burning on marine stratocumulus clouds





radiative impact is cooling of the Earth system. They commonly form off the western continental coasts where upwelling water reduces the ocean temperature. There, lower surface temperatures and strong subsidence induce a shallow inversion layer, confining the marine stratocumulus clouds to roughly the first kilometer of the atmosphere. It

has been estimated that these clouds affect the net radiative balance by -1 Wm<sup>-2</sup> per percent cloudiness in these regions (Klein and Hartmann, 1993).

These clouds are very sensitive to changes in aerosol concentration, especially in stratiform cloud regions west of California (Platnick and Twomey, 1993). The semidirect effect can significantly influence their radiative forcing (e.g. Johnson et al., 2004) and may have a significant role in the climate system.

10

Studies based on large eddy simulations (LES) have addressed the aerosol indirect effect on marine stratocumulus (Feingold et al., 1994; Kogan et al., 1995; Lu and Seinfeld, 2005; Bretherton et al., 2007). Those studies are useful for understanding the underlying mechanisms involved in aerosol cloud interactions, and thus reduce some of the understanding the understanding the underlying mechanisms involved in aerosol cloud interactions, and thus reduce some

of the uncertainty in the estimation of the aerosol indirect effect. However, they have only been applied to idealized cases, using parameters retrieved from in-situ measurements during field intensives. LES cannot be used to build a climatology of the aerosol indirect effect.


In contrast, satellite based studies are directly applied to real cases, and can be used to study the aerosol indirect effect over a long time period and a large area (e.g. Kaufman et al., 2005; Jensen et al., 2008). But satellite-based studies are known to suffer from retrieval bias. In cloudy pixels, the aerosol concentration integrated over the total column (aerosol optical depth, AOD) is unknown. Typically, an assumption is made that aerosol concentration is horizontally homogeneous between cloudy and clear sky regions. This hypothesis cannot be applied to marine stratocumulus clouds which can caver a large region without any breaks in clouds to allow remote sensing

which can cover a large region without any breaks in clouds to allow remote sensing of the aerosols. Furthermore, the AOD retrieved near clouds can be affected by meteorological bias. For instance, Mauger et al. (2007) have shown that both AOD and cloud fraction are correlated with static stability. Another weakness is due to the fact

# **ACPD**

9, 14529–14570, 2009

#### Effect of biomass burning on marine stratocumulus clouds





that the aerosol vertical distribution is usually unknown, while it is a key component of the aerosol indirect effect (Johnson et al., 2004).

Previous studies (Schwartz et al., 2002; Chameides et al., 2002) have used column-integrated anthropogenic aerosol burden from chemical transport models with satellite
 <sup>5</sup> derived cloud products to study anthropogenic aerosol indirect effects. In those studies, aerosol and cloud products were independently derived.

To remove the aerosol bias from satellite retrievals, and to improve quantification of the aerosol vertical distribution, Avey et al. (2007) combined satellite cloud products with aerosol tracers from the FLEXPART Lagrangian particle dispersion model. They were able to diagnose the collocation of clouds and aerosols because of the bich vertice.

<sup>10</sup> were able to diagnose the collocation of clouds and aerosols because of the high vertical resolution of the model. By using passive tracers, they also discarded any feedback from cloud on aerosols, and thus worked with independent parameters (passive tracer and clouds). They found that cloud droplet effective radius was smaller and cloud optical depth greater when the model indicated that polluted air masses were collocated with clouds.

In this paper, satellite products from the MODerate-resolution Imaging Spectroradiometer (MODIS) and the imager on the Geostationary Operational Environmental Satellite located at 135° W (GOES-WEST) are combined with FLEXPART to improve our understanding of (1) how biomass burning aerosols affect the cloud fraction and cloud albedo of marine stratocumulus clouds west of California, and (2) the radiative forcing due to biomass burning aerosols.

As shown by previous studies, marine stratocumulus clouds are sensitive to the aerosol indirect effect. Anthropogenic aerosols impact marine clouds with offshore flow. However, it is difficult to assess the impact of continental air masses, which contain anthropogenic aerosols, on clouds adjacent to polluted regions because the impact

of these air masses before humans modified them is unknown.

20

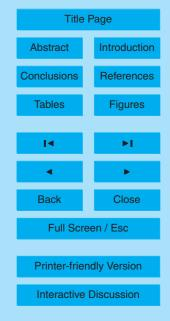
25

While the emission rates of anthropogenic and biogenic aerosols are fairly constant over a season, biomass burning aerosol emissions are highly variable. The frequency and intensity of fires vary from year to year and throughout seasons. Thus for a par-

# **ACPD**

9, 14529–14570, 2009

#### Effect of biomass burning on marine stratocumulus clouds






ticular offshore transport pattern, one can expect to have different BB aerosol concentrations for different days and different years. This variability allows us to study the biomass burning aerosol semi-direct and indirect effect by reducing external effects (meteorology or anthropogenic aerosols).

- Biomass burning and anthropogenic passive tracers are simulated with FLEXPART. In addition, a passive surface tracer (called the continental tracer) is also advected through the model. It has a constant emission rate over the continent. Its purpose is to trace transport pathways from the continent toward the ocean regardless of anthropogenic emissions, and it allows us to segregate marine air from continental air.
- <sup>10</sup> This is very important because the weather conditions that transport continental air across the eastern Pacific affect cloud formation differently from marine air masses. To our knowledge, this is the first time that such a continental tracer is used to study the aerosol indirect effect by comparing cloud properties for conditions with and without BB aerosols, but when the study region is influenced by continental air masses.
- <sup>15</sup> California is an ideal region to assess the impact of biomass burning on marine stratocumulus clouds. The marine stratocumulus clouds are common during summer in the Eastern North Pacific Ocean, with a maximum in June (Klein and Hartmann, 1993). California is also a region known for its numerous wild fires (Westerling et al., 2006). Large wildfires occurred earlier in the summer of 2008 compared to 2006 and
- 20 2007, providing significant interannual variability. Satellite data and model output are analysed for June and July of those 3 years, focusing on 14:00 local time, when solar insolation is high and the aerosol indirect effect is expected to be active. Section 2 presents the modeling methods and satellite products. Section 3 presents the vertical distribution of biomass burning plumes using a plume rise module. Sections 4 and 5
- <sup>25</sup> present the impact of the indirect and semi-direct effect of biomass burning aerosols, respectively. In Sect. 6, the indirect radiative forcing due to biomass burning aerosols is discussed. Finally, conclusions are drawn in Sect. 7.

# **ACPD**

9, 14529–14570, 2009

#### Effect of biomass burning on marine stratocumulus clouds





# 2 Method

# 2.1 Modeling

To simulate air pollution transport, version 6.2 of the FLEXPART Lagrangian particle dispersion model (Stohl et al., 2005 and references therein) is used. This model has been used to successfully simulate the transport of anthropogenic emissions or biomass burning plumes (Stohl et al., 2007; Brioude et al., 2007; Warneke et al., 2009).

FLEXPART was driven by meteorological data from the National Centers for Environmental Prediction (NCEP) Global Forecast System (GFS) with a temporal resolution of 3 h (analyses at 00:00, 06:00, 12:00, 18:00 UTC ; 3-h forecasts at 03:00, 09:00, 15:00,


- 21:00 UTC), and 26 vertical levels. Horizontal resolution was 0.5×0.5 degrees globally for the 2008 dataset, and 1×1 degree globally for the 2006 and 2007 datasets. Millions of particles in FLEXPART were transported both by the resolved GFS winds and parameterized subgrid motions. FLEXPART parameterizes turbulence in the boundary layer by solving Langevin equations for Gaussian turbulence (Stohl and Thomson,
- 1999). BL heights are calculated using a combined Richardson number and lifting parcel technique (Vogelezang and Holtslag, 1996). FLEXPART also has a parameterization scheme for convection (Forster et al., 2007). The horizontal resolution of the FLEXPART output domain was 0.15×0.15 degrees, with 13 levels between 0 and 10 km with a vertical resolution of 150 m in the first 600 m, 200 m up to 1000 m, and 300 m up to 1600 m.
  - An anthropogenic aerosol tracer was computed, based on anthropogenic CO emissions from the EPA 1999 National Emission Inventory at 44 km resolution (Frost et al., 2006). Injection heights of point sources in the model are specified in the inventory, while the mean injection height of area sources was between 0 and 20 m. We will use MODIS-derived aerosol mass concentration in Sect. 4.1 to convert the anthropogenic
  - CO tracer into an anthropogenic aerosol mass concentration.

Because the aerosol-cloud interaction is sensitive to the aerosol vertical distribution, it is necessary to have a realistic biomass burning injection height for each fire. A

# **ACPD**

9, 14529-14570, 2009

# Effect of biomass burning on marine stratocumulus clouds





fixed injection height would over or underestimate the aerosol concentration within the continental boundary layer. To address this issue, the plume rise module described by Freitas et al. (2007) is used to calculate the injection height of each fire. The size and fire radiative power (FRP) of each fire are retrieved from the Wildfire Automated


- <sup>5</sup> Biomass Burning Algorithm (WF\_ABBA; Prins et al., 1998). The sensible heat flux released by the fires is calculated assuming that the radiative fraction of the total fire energy released was approximately 10% (Wooster et al., 2005; Freeborn et al., 2008). The vertical profiles of temperature and humidity are retrieved from the GFS profiles interpolated linearly in space and time. To calculate the black carbon emission, the
- formula from Seiler and Crutzen (1980), based on emission factors and area burned is used. The emission factor of particle matter PM2.5 from Wiedinmyer et al. (2006) is used as a proxy of aerosol emission. The area burned is assumed to be linearly correlated with the size of the GOES hot spots. The biomass burning in 2006, 2007 and 2008 was mainly from forest (60%), grassland (22%), shrubland (7%) and cropland (4%).

Average FRP and fire size are compiled per land use type and per hour to fill in missing data when fire hotspots are detected but contamination in the pixel prevents the algorithm from accurately calculating the size and FRP. The fire detections with low confidence are removed from the analysis. Continuous emissions are assumed when 2 hot spots were detected in the same  $8 \times 8 \text{ km}^2$  area within 6 h. The missing fire size and

- <sup>20</sup> hot spots were detected in the same 8×8 km<sup>2</sup> area within 6 h. The missing fire size and FRP are filled in with the average values explained above. Rather than calculating a single injection height for each fire, we computed an injection height probability density function (PDF). Because the sensible heat flux is considered to be the most uncertain parameter in the plume rise module, 11 different sensible heat flux values (ranging
- from 10% to 110% of its initial value) were applied in the plume rise module for each fire. The particles are released randomly according to the obtained vertical PDF. Even though uncertainties can arise from the heat flux, the size of the fire and the injection height module itself, the final injection height is mainly influenced by the stability of the atmosphere, as shown by Kahn et al. (2007).

9, 14529–14570, 2009

#### Effect of biomass burning on marine stratocumulus clouds





In conjunction with the biomass burning tracer, a continental tracer has been used in this study to represent the transport pattern of continental air masses over the ocean. This passive tracer has a constant emission rate at all locations over western North America, between 131° W and 90° W. It is released between the surface and 150 m.

- The BB aerosol, anthropogenic and continental tracers are passive. They don't undergo wet or dry deposition. This limitation can reduce the validity of the tracer products under precipitating conditions. However, an ageclass of 5 days is used for the anthropogenic and biomass burning aerosol tracers, which is roughly the CCN lifetime in clouds (Twomey and Wojciehowski, 1969; Avey et al., 2007). An ageclass is defined as
- the time elapsed since the particles were released. A passive tracer with an ageclass of 5 days means that the age of a given passive tracer ranges between 0 and 5 days. According to the monthly rainfall detected by the Tropical Rainfall Measuring Mission (TRMM, url: http://trmm.gsfc.nasa.gov/trmm\_rain/Events/trmm\_climatology\_3B43.html) satellite, the precipitation from marine clouds west of California is negligible. Little impact from precipitation is expected as marine strategumulus clouds are generally as-
- <sup>15</sup> impact from precipitation is expected as marine stratocumulus clouds are generally associated with either no precipitation or drizzle in California during summertime, except when rift areas (areas of broken stratocumulus) pass through the domain. These areas are typically characterized by pristine marine air, large droplet sizes, an open cellular structure, and drizzle (e.g., Sharon et al., 2006).

#### 20 2.2 Satellite products

Cloud fraction was calculated with two methods. In the first method, we used the 4-km infrared (10.9 micrometers) and low altitude water vapor (3.9 micrometers) channels from the imager on the GOES-WEST satellite, and applied the algorithm of Jedlovec and Laws (2003). In the second method, we detected low level clouds using the 1 km
visible channel from GOES and a spatial coherence method compared to a cloud-free surface reflectance calculated over 20 days by selecting the darkest pixels to detect low level clouds. Then the cloud cover was averaged over 0.15×0.15° grid cells to provide the cloud fraction. Based on the infrared channel, grid cells with high clouds are

9, 14529–14570, 2009

#### Effect of biomass burning on marine stratocumulus clouds





removed. These two techniques provide similar results, with the differences presented in the discussion section.

We used the GOES shortwave broadband albedo, droplet effective radius, liquid water path, and optical depth data from the near-real time cloud products described by

- <sup>5</sup> Minnis et al. (2004; available at url: http://www-angler.larc.nasa.gov/). Those products were derived using the methods of Minnis et al. (2009) and are available at a nominal resolution of 8 km, and averaged onto the same  $0.15 \times 0.15^{\circ}$  grid as used for the cloud fractions. The GOES visible channel was calibrated each month against the Terra MODIS 0.64- $\mu$ m channel as described by Minnis et al. (2002). The MODIS level-3
- <sup>10</sup> Cloud Condensation Nuclei and Aerosol Mass Concentration products (Remer et al., 2005) were used to assess the validity of the calculation of biomass burning aerosols, and to convert the arbitrary model concentrations of biomass burning, anthropogenic and continental tracer into realistic aerosol mass concentrations.

# 3 Vertical distribution of biomass burning plumes

- <sup>15</sup> The vertical injection height distribution relative to the boundary layer height in 2008 (Fig. 1a) has a mode at the top of the boundary layer. About 70% of the biomass burning plumes remains in the BL, and 30% is injected above. The distribution is consistent with the satellite based results from Kahn et al. (2008) over the Alaska-Yukon region during summer 2004. It is evident that the injection height is influenced
- <sup>20</sup> by the static stability of the atmosphere, as shown by Kahn et al. (2007). The biomass burning plumes are typically trapped at the bottom of the first stable layer encountered in the atmosphere, which is on average colocated with the top of the boundary layer. The fires occured mainly in the California Central Valley, the Los Angeles basin and in the Sierra Madre mountains (Fig. 1b). On average, biomass burning aerosols were lageted even the Eastern North Pagific Opena Cov of the time in 2000 and 2000.
- <sup>25</sup> located over the Eastern North Pacific Ocean 60% of the time in 2006 and 2008, and 39% of the time in 2007 for June and July.

Figure 1d presents the average vertical mass distribution of biomass burning tracer





over the Central Valley in California. The mass concentration unit of the biomass burning tracer is arbitrary at this stage. We will use the MODIS aerosol mass concentration in the next section to calibrate it. The mass of biomass burning is at a maximum near the surface and decreases slowly with height in the boundary layer, and more rapidly
 <sup>5</sup> above. This average distribution is different from the injection height distribution because the transport over the continent tends to homogenize the tracer in the boundary

Offshore and near the coast (Fig. 1c), the average vertical mass distribution is different, with the maximum located above the marine boundary layer (MBL) in a layer about 500 m thick. Along the California coast, upwelling decreases the sea surface temperature, strengthening the temperature inversion and making the MBL shallower compared to the MBL further offshore. The temperature in the MBL is lower than above. Mixing of free tropospheric biomass burning down into the MBL is inefficient because of the stable layer. Owing to the large scale subsidence in this region and the strong static tstability, the biomass burning layer is trapped above the inversion layer offshore.

This offshore vertical distribution can potentially increase the temperature of the atmosphere above the MBL via the so called semi-direct effect of absorbing aerosols. According to previous studies (Johnson et al., 2004), this effect can reduce the vertical entrainment of dry air from above, and increase the LWP and the cloud albedo.

## 20 4 Indirect effect of biomass burning aerosols

#### 4.1 Biomass burning concentration

layer over 5 days.

To study the indirect effect from biomass burning, we first used the MODIS aerosol mass concentration product over the ocean to convert the arbitrary mass of tracer released by the model to realistic mass concentration values. A particle density of  $1.5 \text{ g cm}^{-3}$  is accumed (a g Traffician et al. 2007). The MODIS aerosol mass concentration values.

<sup>25</sup> 1.5 g cm<sup>-3</sup> is assumed (e.g. Treffeisen et al., 2007). The MODIS aerosol mass concentration product is integrated over the total column.

9, 14529–14570, 2009

#### Effect of biomass burning on marine stratocumulus clouds

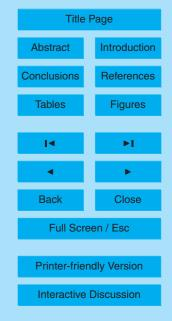




Figure 2 presents the dependence of the MODIS total column aerosol mass concentration on the arbitrary total column mass concentration of the different FLEXPART tracers. We averaged over the column values of the FLEXPART passive tracers at 20 h UTC, which is roughly the overpass time of Terra in this region, to the same grid 5 as the MODIS products.

For each tracer (Fig. 2a, b, and c), the functions (colored lines) which best match the relationship between calculated and measured total column mass (black lines) are calculated using a least squares fitting method. We first calculated the relationship between MODIS aerosol mass concentration with the continental and anthropogenic tracer when there is no biomass burning.

10

Then the relationship between MODIS aerosol mass concentration and BB tracer is calculated by removing the contributions from the continental and anthropogenic tracers on MODIS aerosol mass concentration. An aerosol mass concentration back-ground is subtracted from the MODIS mass concentration so that the estimated FLEX-


- PART mass concentration is equal to zero when the arbitrary FLEXPART mass concentration is zero, explaining the negative MODIS mass concentrations. For each tracer, the relationship has a large standard deviation compared to the mean. However, the relative standard error of the mean ranges between 2 and 10% and thus the mean is statistically meaningful.
- <sup>20</sup> The distribution has more scatter for the continental and anthropogenic tracer than for the biomass burning tracer. This is probably because the continental and anthropogenic tracers include several types of aerosol sources, while the biomass burning tracer is more exclusive.

Figure 2d represents the relationship between the MODIS total column mass with the FLEXPART total column mass. By adding the total column mass of the 3 different tracers, the FLEXPART total column mass (red curve) matches the average MODIS total column mass (green curve).

# **ACPD**

9, 14529–14570, 2009

#### Effect of biomass burning on marine stratocumulus clouds





# 4.2 First indirect effect

5

It has been shown (Twomey, 1977; Platnick and Twomey, 1993), that an increase of the number of aerosol particles results in an increase of cloud optical depth and a decrease in effective radius at constant liquid water content. This so-called Twomey effect is an important factor in cloud-aerosol interactions because it modifies the cloud albedo.

The daily MODIS cloud products include an integrated column CCN product. Figure 3c presents the relationship between the MODIS total column CCN and the FLEX-PART BB concentration, showing that the CCN increases linearly with the BB aerosol number concentration. The relative standard error of the mean ranges between 11 and 20%. It confirms here the potential indirect effect of biomass burning aerosols.

An Indirect Effect (IE) index has been proposed by Feingold et al. (2003) to represent the effect of aerosols on cloud microphysics.

$$\mathsf{IE} = \left(\frac{\partial \ln(\tau_c)}{\partial \ln(\alpha)}\right)_{\mathsf{LPW}} = \left(-\frac{\partial \ln(R_{\theta})}{\partial \ln(\alpha)}\right)_{\mathsf{LPW}}$$

 $\tau_c$  denotes the cloud optical depth,  $R_e$  the effective radius, and  $\alpha$  the aerosol concentration. The IE values range between 0 and 0.33 (Feingold et al., 2001). The higher the IE value, the higher the relative change in cloud microphysics for a relative change in aerosol concentration.

To conduct such a study, the data are sorted by liquid water path (measured by GOES). For  $\alpha$ , the average biomass burning tracer concentration in the marine bound-

<sup>20</sup> ary layer is used. The IE values are calculated when the anthropogenic tracer is low. Figure 3 shows the relationship between BB aerosol tracer and (a) GOES  $\tau_c$  and (b) GOES  $R_e$  for different liquid water path bins. The blue lines represent the power-law functions that match the different distributions using a least squares fitting method. The IE values range from 0.022 for very low LWP (about 40 g m<sup>-2</sup>) to 0.040 at higher LWP (between 80 and 120 g m<sup>-2</sup>). This range of values is lower than previous observations (between 0.02 and 0.17, McComiskey et al., 2009; Feingold et al., 2003), probably

# ACPD 9, 14529-14570, 2009 Effect of biomass burning on marine stratocumulus clouds J. Brioude et al. **Title Page** Introduction Abstract Conclusions References **Figures** Back Full Screen / Esc **Printer-friendly Version**

Interactive Discussion

because of the low hygroscopicity of biomass burning aerosols. Another possibility is the fact that we calculate aerosol and cloud relationships within  $0.15 \times 0.15$  degree grid cells, while correlations between aerosol and cloud are reduced at increasingly larger scales (McComiskey et al., 2009).

- <sup>5</sup> The dependency of IE for LWP values ranging from 40 to  $80 \text{ gm}^{-2}$  could arise for many reasons. In some cases of low LWP, the clouds are broken or scattered and  $R_e$  is likely overestimated while  $\tau_c$  may be too large (Kato et al., 2006). It is also possible that the extinction from biomass burning aerosols above the cloud could affect the retrieval of  $\tau_c$  and  $R_e$  from satellite (Haywood et al., 2003; Wilcox et al., 2009) by reducing the reflectance at several wavelengths, especially for thin clouds. Another possibility is that the sensitivity of the cloud albedo to an increase in CCN (the cloud susceptibility) increases with the albedo, and reaches a maximum for an albedo of 0.5
- (Platnick and Twomey, 1993). In this case, the susceptibility of the cloud albedo is higher at a LWP of  $80 \text{ gm}^{-2}$  than at  $40 \text{ gm}^{-2}$ , because the average cloud albedos are 0.42 and 0.30, respectively.

The IE values obtained for the indirect effect of biomass burning aerosols are in agreement with previous satellite studies (e.g. Bréon et al., 2002). These results demonstrate that the first indirect effect from biomass burning does occur in this region. The results also show that BB aerosol calculations can be applied to study the overall impact of biomass burning on marine stratocumulus clouds.

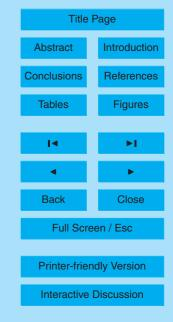
#### 5 Semi-direct effect

20

25

To examine the semi-direct effect of BB aerosols, we only use data with a continental tracer concentration greater than 0 to avoid the contrasting meteorological properties between continental air advected over the adjacent ocean and purely marine air masses. In this case, we compare only the differences in cloud properties between continental air with and without biomass burning. To our knowledge, this is the first time that such a continental tracer is used to isolate purely marine air masses from 9, 14529–14570, 2009

#### Effect of biomass burning on marine stratocumulus clouds





continental airmasses.

The average GOES cloud fraction over the ocean (Fig. 4) ranges between 0.7 and 0.8. The cloud fraction is lower near the coast than offshore, because of a lower specific humidity and diminished surface-air temperature contrast. The average GOES

- <sup>5</sup> cloud albedo is between 0.3 and 0.35. This average value was calculated using data having a cloud fraction exceeding 0.8 to avoid errors due to broken cloud effects. The average FLEXPART continental tracer within the first kilometer in altitude decreases with distance from shore. The FLEXPART biomass burning tracer concentration within the first km in altitude is greatest south of Los Angeles (9  $\mu$ g m<sup>-3</sup>), and also decreases
- with distance from shore. The GFS specific humidity is larger away from the coast while the lower tropospheric stability (LTS; GFS temperature difference between an altitude of 1.5 km and the surface) decreases with distance from shore. This is probably the consequence of the upwelling which reduces the sea surface temperature (SST) near the coast and then increases the stability of the lower troposphere.
- 15

The data are divided according to intervals of humidity, surface temperature and LTS as these are the meteorological factors with the greatest influence on cloud properties (e.g. Kaufman et al., 2005).

To remove the impact of meteorology on the variability of cloud fraction and cloud albedo, the average impact of biomass burning on the cloud fraction and albedo is calculated in data subdivisions (each representing 1/16 of data) based on intervals of low and high tropospheric stability, humidity, surface temperature, and continental tracer, for each grid cell. Within each grid cell, the median of each distribution is used to separate the data into low and high intervals, so that each of the 16 subdivisions has the same sample size.

To show the robustness of the method, the impact of biomass burning aerosols on cloud fraction and cloud albedo is compared for the subdivisions using continental tracer, high continental tracer only (continental tracer concentration greater than the median), and anthropogenic tracer in place of the continental tracer. The results are shown in Table 1 and will be discussed later.

# **ACPD**

9, 14529–14570, 2009

#### Effect of biomass burning on marine stratocumulus clouds





Figure 5 shows the average cloud fractions when (a) there are no FLEXPART biomass burning aerosols and (b) when there are FLEXPART biomass burning aerosols between the surface and 1 km. The differences between Fig. 5a and b are the direct consequence of the presence of biomass burning tracers.

- <sup>5</sup> On average, the cloud fraction is most strongly influenced by the humidity and LTS. The greater the humidity or LTS, the larger the cloud fraction. This is due to the fact that an increase of LTS reinforces the inversion layer, and thus increases the stability of the marine boundary layer, which reduces the vertical entrainment of dry air from above.
- <sup>10</sup> It is clear that the higher the surface temperature, the lower the cloud fraction. By increasing the temperature, the relative humidity is reduced. Cloudiness can also reduce surface insolation and hence surface temperature

Continental tracer tends to be associated with increased cloud fraction. However, it is less evident compared to the different meteorological parameters. A higher continental tracer is related to a larger percentage of air coming from the continent, implying different transport patterns or different meteorological situations, but also an increase of biogenic and anthropogenic aerosols.


The overall impact of biomass burning on cloud fraction over the ocean is positive. On average, the highest impacts of biomass burning on cloud are found at high hu-<sup>20</sup> midity and low LTS. High humidity promotes greater cloud fraction, and thus larger differences in cloud fraction can occur in the presence of BB aerosols. The fact that the greatest impacts are found at low LTS is probably a sign that the biomass burning tends to increase the LTS, and thus reduce the vertical entrainment of dry air from above.

We do not expect any influence of biomass burning aerosols on the GFS meteorological parameters used in this study. It is unlikely that the data assimilation in the NCEP GFS model takes into account the thermal radiative impact of the biomass burning plumes, especially over the ocean, because of the sparse in-situ measurements. As a result, it is possible that the vertical distribution of biomass burning aerosols is

# **ACPD**

9, 14529–14570, 2009

#### Effect of biomass burning on marine stratocumulus clouds





less accurate near the marine inversion layer. However, the uncertainty of the tracer's vertical distribution probably does not affect its advection. We do not expect a large differential advection which can compromise our aerosol calculations in grid cells of 2.25×2.25°. Because we are focusing on the presence or absence of biomass burning
 <sup>5</sup> aerosols between the surface and 1 km, the uncertainties in the vertical distribution of biomass burning aerosols have a minor impact on the results.

Figure 6 presents the average differences in cloud fraction ( $\Delta f$ ), albedo ( $\Delta A$ ) and LWP due to the presence of biomass burning aerosols. The grid cells with a significant difference (95% confidence) are highlighted by black stars. The meteorological conditions (from NCEP GFS) in terms of LTS, humidity and temperature are the aver-

- <sup>10</sup> conditions (from NCEP GFS) in terms of LTS, humidity and temperature are the average values shown in Fig. 4. The difference in cloud fraction is positive along the coast within a band about 500 km wide. The values range between +0.1 and +0.25, with an average value of +0.143. Further away from the coast,  $\Delta f$  is close to zero or negative with values between 0 and -0.05, with an average value of -0.023.
- <sup>15</sup> Δ*A* is also significant. Within the same coastal band, Δ*A* is positive, with an increase of +0.02 to +0.1 (average value of +0.038). These values are associated with positive differences in LWP between +5 to +20 gm<sup>-2</sup>. Further away from the coast, Δ*A* is negative, with values of 0 to -0.02 (average value of -0.006), associated with slightly negative differences in LWP values.
- <sup>20</sup> These results are not very sensitive to the use of high continental tracer or anthropogenic tracer rather than continental tracer to subdivide the data (see Table 1). Variability in meteorological parameters does not explain the differences in cloud fraction and albedo. The difference in specific humidity is small within the band along the coast, with an average difference value of  $+0.15 \text{ g kg}^{-1}$ . The difference in LTS is also small.
- Within the band along the coast, negative and positive values are found, between -0.2 and +0.2°C. The difference in surface temperature ranges between 0 and 1° along the coast. The grid cells with significant differences in meteorological parameters are quite rare.

A multivariate regression is applied to calculate the dependence of f and A on spe-

# ACPD 9, 14529-14570, 2009 Effect of biomass burning on marine stratocumulus clouds J. Brioude et al. **Title Page** Introduction Abstract Conclusions References Tables **Figures** Back Close Full Screen / Esc **Printer-friendly Version** Interactive Discussion



cific humidity (q), LTS, surface temperature ( $T_s$ ), boundary layer height (BLH), continental tracer ( $C_{cont}$ ) and anthropogenic tracer ( $C_{anthro}$ ) using all the data available over the ocean.

To conduct the multivariate regression, the following power law equations are used:

5 
$$f = a_0 \cdot (\text{LTS} + 20)^{a_1} \cdot \text{BLH}^{a_2} \cdot T_s^{a_3} \cdot q^{a_4} \cdot C_{\text{cont}}^{a_5} \cdot C_{\text{anthro}}^{a_6}$$
  
 $A = b_0 \cdot (\text{LTS} + 20)^{b_1} \cdot \text{BLH}^{b_2} \cdot T_s^{b_3} \cdot q^{b_4} \cdot C_{\text{cont}}^{b_5} \cdot C_{\text{anthro}}^{b_6}$ 

The results were better using power law equations rather than linear equations. We applied an offset of  $20^{\circ}C$  on LTS to have positive values only. The results of the multivariate regression on *f* and *A* are shown in Fig. 7. A summary of the multivariate regression is shown in Table 2. It presents the variations in *f* and *A* due to a change from the 5th to 95th percentile of the average meteorological parameters and aerosols, and the factors used in the multivariate regressions.

The multivariate regression is applied to the average meteorological values found in the presence or absence of biomass burning aerosols in each grid cell. By subtracting the *f* and *A* for these two situations, the variation in *f* and *A* resulting from the variations in meteorological parameters and aerosol burden can be estimated in the 16 different subdivisions. Because these variations in *f* and *A* represent the error inherent to our method of assessing the average differences in cloud fraction ( $\Delta f$ ) and cloud albedo ( $\Delta A$ ) due to the presence of biomass burning aerosols, we call them the biases in the difference in cloud fraction ( $\varepsilon_f$ ) and cloud albedo ( $\varepsilon_{Alb}$ ) due to the meteorological parameters and aerosol burden (change in anthropogenic and biogenic aerosols).

Figure 8 shows the bias in the difference in cloud fraction  $\varepsilon_f$  (top). Within the band along the coast, the overall biases  $\varepsilon_f$  and  $\varepsilon_A$  are small.  $\varepsilon_f$  ranges between -0.04 and +0.03 with an average value of -0.01 (average relative bias  $\varepsilon_f/\Delta f$  of -5%).  $\varepsilon_A$ 

(Fig. 8, bottom) ranges between -0.016 and -0.007 with an average value of -0.01 (average relative bias  $\varepsilon_A/\Delta A$  of -37%). These results demonstrate that the method to remove the impact from meteorological parameters and aerosols from our analysis was successful.

# ACPD 9, 14529–14570, 2009 Effect of biomass burning on marine stratocumulus clouds J. Brioude et al. **Title Page** Introduction Abstract Conclusions References **Figures** Back Close Full Screen / Esc **Printer-friendly Version** Interactive Discussion



Further away from the coast, in the area with negative  $\Delta f$ , the bias ranges between -0.04 and +0.01.  $\varepsilon_f$  is large compared to  $\Delta f$  (average relative bias of 48%). The average relative bias in cloud albedo is -70%.  $\varepsilon_f$  and  $\varepsilon_A$  are large in this region, and cannot be neglected.

#### 5 6 Discussion

To estimate the variation in radiative flux resulting from a change in cloud fraction and cloud albedo due to biomass burning, we used the same approach as described in Seinfeld and Pandis (1998). An ocean surface albedo equal to 0 is assumed. In this case, a single-reflection radiative model is needed. The outgoing radiative flux at the top of the atmosphere (TOA)  $F_{out}$  is equal to

 $F_{\rm out} = F_{\rm in} \cdot T^2 \cdot f \cdot A$ 

15

20

 $F_{in}$  denotes the incoming flux at the top of the atmosphere, T is the atmospheric transmittance, f is the cloud fraction and A the cloud albedo. T includes the extinction of the atmosphere but also the solar absorption from the biomass burning aerosols. The perturbed outgoing radiative flux due to biomass burning indirect effect can be expressed as

$$F_{\text{out}} + \Delta F_{\text{out}} = F_{\text{in}} \cdot T^2 \cdot (f \cdot A + \Delta f \cdot A + f \cdot \Delta A + \Delta f \cdot \Delta A)$$

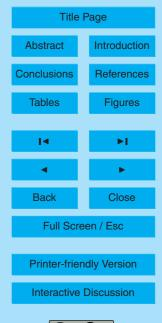
 $\Delta f$  and  $\Delta A$  denote the variations in cloud fraction and cloud albedo due to the presence of biomass burning aerosols (see Fig. 6 and Sect. 5). Therefore the relative indirect radiative forcing due to biomass burning aerosols  $\delta F$  (%) can be expressed as

$$\delta F = \frac{\Delta F_{\text{out}}}{F_{\text{in}} \cdot T^2} = \Delta f \cdot A + f \cdot \Delta A + \Delta f \cdot \Delta A$$

A negative sign of  $\delta F$  indicates a cooling influence. We calculated also the standard deviation ( $\sigma_F$  assuming Gaussian distributions for  $\Delta f$  and  $\Delta A$ ) and the bias ( $\varepsilon_F$  using  $\varepsilon_f$  and  $\varepsilon_A$  rather than  $\Delta f$  and  $\Delta A$ ) in  $\delta F$ .

J. Brioude et al.

stratocumulus clouds





We estimate that the uncertainty associated with the use of continental or anthropogenic tracers to subdivide the data and then study the indirect radiative forcing by biomass burning aerosols is  $\pm 0.5\%$  (Table 1).

The biomass burning has a negative indirect radiative forcing  $\delta F$  of up to -10%<sup>5</sup> within the 500 km-wide band along the coast (Fig. 9). Within this region, the average value of  $\delta F$  is -7.45% (-7.46% using the cloud fraction calculated with the visible channel) with a standard deviation  $\sigma_F$  of 1.72% (1.75% using visible channel) and an average bias due to meteorological parameters and aerosols  $\varepsilon_F$  of +0.89%. The similar results using two different methods to compute the cloud fraction confirm the 10 robustness of the cloud fraction calculations.


Using high continental or anthropogenic tracers to subdivide the data (Table 1) also gives similar results, with average values of -6.92% and -7.78% respectively, which fall within the range of the standard deviation.

- The average vertical distribution of biomass burning tracer shows a maximum of 6 µg m<sup>-3</sup> above the marine boundary layer within the region near the coast (Fig. 9). The presence of BB aerosols presumably increases the temperature of the local air mass by absorbing solar energy and converting it into thermal energy. Johnson et al. (2004) have shown that this process increases the static stability and reduces the vertical entrainment of dry air and absorbing aerosols. It has been shown that within this region, the biomass burning increases the cloud fraction, cloud albedo and LWP.
- FLEXPART suggests that a significant quantity of absorbing aerosols are also located in the marine boundary layer ( $4 \mu g m^{-3}$ ). It is possible that FLEXPART overestimates the number of aerosols within the marine BL near the coast. FLEXPART is not a mesoscale model, and cannot fully resolve the marine inversion layer, or apply any feedback
- <sup>25</sup> on the temperature of the air mass due to the transport of aerosols. The temperature of the air masses above the marine BL is probably underestimated and thus the vertical entrainment through the marine BL is overestimated in the model, which explains the significant quantity of aerosols in the marine boundary layer.

# **ACPD**

9, 14529–14570, 2009

#### Effect of biomass burning on marine stratocumulus clouds





Further offshore, the indirect radiative forcing  $\delta F$  by biomass burning is slightly positive with values up to +2%. The average impact is +1.15%, with a standard deviation  $\sigma_F$  of 0.34% and a bias  $\varepsilon_F$  of +0.49% The standard deviation and the bias are small compared to the average value indicating that the positive impact of biomass burning in this region is statistically significant. Using the high continental or anthropogenic tracer to subdivide the data (Table 1), the average values are +0.78% and +1.72% respectively.

According to FLEXPART, the average vertical distribution of biomass burning aerosols in this region differs from the near-shore profile, with a relatively constant <sup>10</sup> profile between the surface and 1.2 km of  $1 \mu g m^{-3}$  of biomass burning aerosol. The concentration is 6 times smaller than what is found near the coast. Away from the coast, the MBL is deeper because the sea surface temperature is higher. Therefore the temperature inversion layer is weaker, which increases the entrainment of air from above. The biomass burning aerosols can potentially increase the temperature in the <sup>15</sup> MBL, reduce the relative humidity and thus reduce the cloud fraction.

Between the surface and 1 km, the biomass burning concentration was 4% smaller in 2007 than in 2006, and 66% higher in 2008 than in 2006. We attempted to relate the indirect radiative forcing due to biomass burning aerosols within the region along the coast to the difference in biomass burning emissions over the 3-year time period.

<sup>20</sup> Figure 10 presents the indirect radiative forcing in intervals of biomass burning concentration in the first kilometer of the atmosphere during 2006, 2007 and 2008.

The lowest biomass burning concentration bin (lower than  $3.3 \,\mu g \,m^{-3}$ ) is associated with an indirect radiative forcing of  $-5.7\% \pm 1.31\%$  and was most common in 2006 (contribution of 45%). For the highest biomass burning concentrations bin (higher than  $15 \,\mu g \,m^{-3}$ ), the average indirect radiative forcing is  $-8.57\% \pm 1.95\%$ , and occurred most frequently in 2008 (contribution of 57%).

25

These results imply that an increase in biomass burning concentration increases the heating of the air mass above the inversion layer, increases the strength of the inversion layer and reduces the vertical entrainment of dry air and absorbing aerosols. The

# ACPD

9, 14529–14570, 2009

#### Effect of biomass burning on marine stratocumulus clouds





results also show that BB aerosols in 2008 had a greater impact on indirect radiative forcing than 2006, because of larger emissions of biomass burning aerosols.

## 7 Conclusions

Satellite products from GOES and MODIS and biomass burning aerosol calculations from FLEXPART are used to assess the biomass burning indirect effect on marine stratocumulus clouds west of California in June and July 2006, 2007 and 2008.

A novel aspect of our analysis was the use of a continental tracer to segregate the data according to air mass origin and the associated differences in meteorology. We focused on biomass burning aerosol rather than anthropogenic aerosol because the high

- variability in biomass burning aerosol allowed us to clearly study the impact of continental air on marine stratocumulus clouds in the presence or absence of biomass burning aerosols. A similar analysis cannot be easily done with anthropogenic aerosols, which are always present in the continental air masses of the western USA.
- A study of the first indirect effect from biomass burning was conducted at constant liquid water path (LWP). The indirect effect index (IE) values based on the relationship between cloud optical thickness or effective radius and biomass burning concentration ranged between 0.02 and 0.04, depending on the LWP value. These values are relatively small, perhaps because of the low hygroscopicity of the biomass burning aerosols or because the cloud and aerosol interaction are studied over a large spatial scale (McComiskey et al., 2009).

Biomass burning aerosols increased the cloud fraction within a 500 km-band along the coast by +0.143, and the cloud albedo by +0.038, resulting in an indirect radiative forcing of -7.45% ±1.72% (cooling). The bias from meteorology is +0.89% which means that the average result is slightly underestimated. This region has an average vertical distribution of biomass burning aerosols that maximizes above the inversion layer. The semi-direct effect from biomass burning aerosols appears to increase the lower tropospheric stability, reducing the vertical entrainment of dry air and absorbing

# ACPD 9, 14529–14570, 2009 Effect of biomass burning on marine stratocumulus clouds J. Brioude et al. **Title Page** Introduction Abstract Conclusions References **Tables Figures** ►T. Back Full Screen / Esc **Printer-friendly Version** Interactive Discussion



aerosols into marine stratocumulus clouds, promoting shallow cloud maintenance. Away from the coast, biomass burning aerosols reduce the cloud fraction by -0.023, and reduce the cloud albedo by -0.006, resulting in an indirect radiative forcing of  $+1.33\% \pm 0.34\%$ . The bias from meteorological parameters is +0.49%. Even though

- the average impact of biomass burning aerosols is relatively small, it is statistically 5 significant. The vertical distribution of biomass burning aerosols shows a maximum within the marine boundary layer. In this region, the absorbing aerosols can warm the air masses in the marine boundary layer via the semi-direct effect, reducing the relative humidity and cloud cover.
- Future analyses need to include a study of the biomass burning aerosol indirect 10 effect throughout the rest of the day to fully quantify its impact on the radiative balance of the eastern North Pacific Ocean. Improvements in constraining the calculated impact of biomass burning aerosols on cloud fraction and albedo would benefit from ship or aircraft based in situ and lidar measurements of biomass burning aerosols in the marine
- 15 boundary layer.

20

Biomass burning is influenced by moisture and surface winds, with warmer and drier conditions increasing the likelihood of biomass burning (Westerling et al., 2006). According to the IPCC (2007), California will have an increase in surface temperature and a decrease of humidity as a result of climate change. If warmer and drier conditions lead to increased biomass burning in the future, our study implies a higher likelihood of biomass burning aerosols, increasing marine stratocumulus cloud cover and albedo, which would constitute a local negative feedback.

Acknowledgements. The GOES cloud property retrievals were supported by the NASA Applied Sciences Program, the Department of Energy ARM Program through DE-AI02-07ER64546.

# ACPD

9, 14529-14570, 2009

#### Effect of biomass burning on marine stratocumulus clouds





#### References

10

- Andreae, M. O., Rosenfeld, D., Artaxo, P., Costa, A. A., Frank, G. P., Longo, K. M., and Silvas-Dias, M. A. F.: Smoking rain clouds over the Amazon, Science, 303, 1337–1342, doi:10.1126/science.1092779, 2004.
- <sup>5</sup> Albrecht, B. A., Penc, R. S., and Schubert, W. H.: An observational study of cloud-topped mixed layers, J. Atmos. Sci., 42(8), 800–822, 1985.
  - Avey, L., Garrett, T. J., and Stohl, A.: Evaluation of the aerosol indirect effect using satellite, tracer transport model, and aircraft data from the International Consortium for Atmospheric Research on Transport and Transformation, J. Geophys. Res., 112, D10S33, doi:10.1029/2006JD007581, 2007.
- Bréon, F.-M., Tanré, D., and Generoso, S.: Effect of aerosols on cloud droplet size monitored from satellite, Science, 295, 834–838, 2002.
- Bretherton, C. S., Blossey, P. N., and Uchida, J.: Cloud droplet sedimentation, entrainment efficiency, and subtropical stratocumulus albedo, Geophys. Res. Lett., 34, L03813, doi:10.1029/2006GL027648.2007.
- <sup>15</sup> doi:10.1029/2006GL02/648, 2007. Brigude L Cooper O B Trainer M Byers
  - Brioude, J., Cooper, O. R., Trainer, M., Ryerson, T. B., Holloway, J. S., Baynard, T., Peischl, J., Warneke, C., Neuman, J. A., De Gouw, J., Stohl, A., Eckhardt, S., Frost, G. J., McKeen, S. A., Hsie, E.-Y., Fehsenfeld, F. C., and Nédélec, P.: Mixing between a stratospheric intrusion and a biomass burning plume, Atmos. Chem. Phys., 7, 4229–4235, 2007,
- <sup>20</sup> http://www.atmos-chem-phys.net/7/4229/2007/.
  - Chameides, W., Luo, C., Saylor, R., Streets, D., Huang, Y., Bergin, M., and Giorgi, F.: Correlation between model-calculated anthropogenic aerosols and satellite-derived cloud optical depths: Indication of indirect effect?, J. Geophys. Res., 107(D10), 4085, doi:10.1029/2000JD000208, 2002.
- Feingold, G., Stevens, B., Cotton, W. R., and Walko, R. L.: An explicit microphysics/LES model designed to simulate the Twomey Effect, Atmos. Res., 33, 207–233, 1994.
  - Feingold, G., Remer, L. A., Ramaprasad, J., and Kaufman, Y. J.: Analysis of smoke impact on clouds in Brazilian biomass burning regions: An extension of Twomey's approach, J. Geophys. Res., 106(D19), 22907–22922, 2001.
- Feingold, G., Eberhard, W. L., Lane, D. E., and Previdi, M.: First measurements of the Twomey aerosol indirect effect using ground-based remote sensors, Geophys. Res. Lett., 30(6), 1287, doi:10.1029/2002GL016633, 2003.

9, 14529–14570, 2009

Effect of biomass burning on marine stratocumulus clouds

Title Page			
Abstract	Introduction		
Conclusions	References		
Tables	Figures		
14	►I		
•	•		
Back	Close		
Full Screen / Esc			
Printer-friendly Version			
Interactive Discussion			



14553

- Feingold, G., Jiang, H., and Harrington, J. Y.: On smoke suppression of clouds in Amazonia, Geophys. Res. Lett., 32, L02804, doi:10.1029/2004GL021369, 2005.
- Forster, C., Stohl, A., and Seibert, P.: Parameterization of convective transport in a Lagrangian particle dispersion model and its evaluation, J. Appl. Met. Clim, 46, 403–422, doi:10.1175/JAM2470.1, 2007.
- Freeborn, P. H., Wooster, M. J., Hao, W. M., Ryan, C. A., Nordgren, B. L., Baker, S. P., and Ichoku, C.: Relationships between energy release, fuel mass loss, and trace gas and aerosol emissions during laboratory biomass fires, J. Geophys. Res., 113, D01301, doi:10.1029/2007JD008679, 2008.
- Freitas, S., Longo, K., Silva Dias, M., Silva Dias, P., Chatfield, R., Prins, E., Artaxo, P., Grell, G., and Recuero, F.: Monitoring the transport of biomass burning emissions in South America, Environ. Fluid Mech., 5(1–2), 135–167, doi:10.1007/s10652-005-0243-7, 2005.
  - Freitas, S. R., Longo, K. M., Chatfield, R., Latham, D., Silva Dias, M. A. F., Andreae, M. O., Prins, E., Santos, J. C., Gielow, R., and Carvalho Jr., J. A.: Including the sub-grid scale plume rise of vegetation fires in low resolution atmospheric transport models. Atmos. Chem.
- <sup>15</sup> plume rise of vegetation fires in low resolution atmospheric transport models, Atmos. Cherr Phys., 7, 3385–3398, 2007,

http://www.atmos-chem-phys.net/7/3385/2007/.

5

20

- Frost, G. J., McKeen, S. A., Trainer, M., et al.: Effects of changing power plant NOx emissions on ozone in the eastern United States: Proof of concept, J. Geophys. Res., 111, D12306, doi:10.1029/2005JD006354, 2006.
- Hoffman, W. A., Schroeder, W., and Jackson, R. B.: Positive feedbacks of fire, climate, and vegetation and the conversion of tropical savanna, Geophys. Res. Lett., 29 (23), 2087, doi:10.1029/2002GL016021, 2002.

Huffman, G. J., Adler, R. F., Bolvin, D. T., Gu, G., Nelkin, E. J., Bowman, K. P., Hong, Y., Stocker,

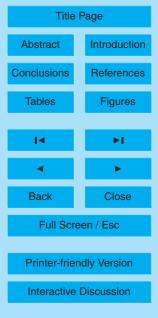
- E. F., and Wolff, D. B.: The TRMM Multi-satellite Precipitation Analysis: Quasi-Global, Multi-Year, Combined-Sensor Precipitation Estimates at Fine Scale, J. Hydrometeor.,8(1), 38–55, 2007.
  - Intergovernmental Panel on Climate Change (IPCC): Climate Change: The Scientfic Basis, Cambridge University Press, UK, 2001, 14296, 2007.
- Jedlovec, G. J. and Laws, K.: GOES cloud detection at the Global Hydrology and Climate Center. Preprints, 12th Conference on Satellite Meteorology and Oceanography, Long Beach, CA, Amer. Meteor. Soc., P1.21, 2003.

Jensen, M. P., Vogelmann, A. M., Collins, W. D., Zhang, G. J., and Luke, E. P.: Investigation of

# **ACPD**

9, 14529–14570, 2009

# Effect of biomass burning on marine stratocumulus clouds





Regional and Seasonal Variations in Marine Boundary Layer Cloud Properties from MODIS Observations, J. Climate, 21, 4955–4973, doi:10.1175/2008JCLI1974.1, 2008.

- Jiang, H., Xue, H., Teller, A., Feingold, G., and Levin, Z.: Aerosol effects on the lifetime of shallow cumulus, Geophys. Res. Lett., 33, L14806, doi:10.1029/2006GL026024, 2006.
- 5 Jin, M. L., Shepherd, J. M., and King, M. D.: Urban aerosols and their variations with clouds and rainfall: a case study for New York and Houston, J. Geophys. Res., 110, D10S20, doi:10.1029/2004JD005081, 2005.
  - Johnson, B. T., Shine, K. P., and Forster, P. M.: The semi-direct aerosol effect: Impact of absorbing aerosols on marine stratocumulus, Q. J. Rov. Meteor. Soc., 30, 1407-1422. doi:10.1256/gj.03.61, 2004.
- 10
  - Kahn, R. A., Li, W.-H., Moroney, C., Diner, D. J., Martonchik, J. V., and Fishbein, E.: Aerosol source plume physical characteristics from space-based multiangle imaging, J. Geophys. Res., 112, D11205, doi:10.1029/2006JD007647, 2007,

Kahn, R. A., Chen, Y., Nelson, D. L., Leung, F.-Y., Li, Q., Diner, D. J., and Logan, J. A.: Wildfire

- smoke injection heights: Two perspectives from space. Geophys. Res. Lett., 35, L04809. 15 doi:10.1029/2007GL032165, 2008.
  - Kato, S., Hinkelman, L. M., and Cheng, A.: Estimate of satellite-derived cloud optical thickness and effective radius errors and their effect on computed domain-averaged irradiances, J. Geophys. Res., 111, D17201, doi:10.1029/2005JD006668, 2006.
- <sup>20</sup> Kaufman, Y. J., Koren, I., Remer, L. A., Rosenfeld, D., and Rudich, Y.: The effect of smoke, dust, and pollution aerosol on shallow cloud development over the Atlantic Ocean, Proc. Natl. Acad. Sci. USA, 102(32), 11207-11212, 2005.
  - Khain, A. P., Rosenfeld, D., and Pokrovsky, A.: Simulating convective clouds with sustained supercooled liquid water down to -37.5279C using a spectral microphysics model, Geophys. Res. Lett., 28, 3887–3890, 2001.
  - Klein, S. A. and Hartmann, D. L.: The seasonal cycle of low stratiform clouds, J. Climate, 6, 1588-1606, 1993.

Kogan, Y. L., Khairoutdinov, M. P., Lilly, D. K., Kogan, Z. N., and Liu, Q.: Modeling of stratocumulus cloud layers in a large eddy simulation model with explicit microphysics, J. Atmos. Sci.,

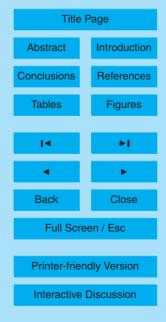
52. 2923-2940. 1995 30

25

Koren, I., Kaufman, Y. J., Rosenfeld, D., Remer, L. A., and Rudich, Y.: Aerosol invigoration and restructuring of Atlantic convective clouds, Geophys. Res. Lett., 32, L14828, doi:10.1029/2005GL023187, 2005.

9, 14529–14570, 2009

## Effect of biomass burning on marine stratocumulus clouds





- Lohmann, U. and Feichter, J.: Can the direct and semi-direct aerosol effect compete with the indirect effect on a global scale?, Geophys. Res. Lett., 28, 159–161, 2001.
- Lu, M.-L. and Seinfeld, J. H.: Study of the Aerosol Indirect Effect by Large-Eddy Simulation of Marine Stratocumulus, J. Atmos. Sci. , 62, 3909–3932, 2005.
- McComiskey, A. and Feingold, G.: Quantifying error in the radiative forcing of the first aerosol indirect effect, Geophys. Res. Lett., 35, L02810, doi:10.1029/2007GL032667, 2008.
  - McComiskey, A., Feingold, G., Frisch, A. S., Turner, D. D., Miller, M. A., Chiu, J. C., Min, Q., and Ogren, J. A.: An assessment of aerosol-cloud interactions in marine stratus clouds based on surface remote sensing, J. Geophys. Res., 114, D09203, doi:10.1029/2008JD011006, 2009.
  - McKeen, S. A., Wotawa, G., Parrish, D. D., Holloway, J. S., Buhr, M. P., Hubler, G., Fehsenfeld,
    F. C., and Meagher, J. F.: Ozone production from Canadian wildfires during June and July of 1995, J. Geophys. Res., 107(D14), 4192, doi:10.1029/2001JD000697, 2002.
  - Medeiros, B., Stevens, B., Held, I. M., Zhao, M., Williamson, D. L., Olson, J. G., and Brether-
- ton, C. S.: Aquaplanets, Climate Sensitivity, and Low Clouds, J. Climate, 21, 4974–4991, doi:10.1175/2008JCLI1995.1, 2008.
  - Minnis, P., Nguyen, L., Smith Jr., W. L., Khaiyer, M. M., Palikonda, R., Spangenberg, D. A., Doelling, D. R., Phan, D., Nowicki, G. D., Heck, P. W., and Wolff, C.: Real-time cloud, radiation, and aircraft icing parameters from GOES over the USA, Proc. 13th AMS Conf. Satellite Oceanogr. and Meteorol., Norfolk, VA, Sept. 20–24, CD-ROM, P7.1, 2004.
  - Minnis, P., Nguyen, L., Doelling, D. R., Young, D. F., Miller, W. F., and Kratz, D. P.: Rapid calibration of operational and research meteorological satellite imagers, Part I: Evaluation of research satellite visible channels as references, J. Atmos. Oceanic Technol., 19, 1233–1249, 2002.
- <sup>25</sup> Minnis, P., Sun-Mack, S., Young, D. F., Heck, P. W., Garber, D. P., et al.: Cloud property retrieval techniques for CERES using TRMM VIRS and Terra and Aqua MODIS data, IEEE Trans. Geosci. Remote Sens., submitted, 2009.

Platnick, S. and Twomey, S.: Determining the susceptibility of cloud albedo to changes in droplet concentration with the advanced very high resolution radiometer, J. Appl. Meteorol.,

<sup>30</sup> **33**, **334–347**, **1993**.

10

20

Prins, E., Feltz, J., Menzel, W., and Ward, D.: An overview of GOES-8 diurnal fire and smoke results for SCAR-B and 1995 fire season in South America, J. Geophys. Res., 103(D24), 31821–31835, 1998.

# **ACPD**

9, 14529–14570, 2009

## Effect of biomass burning on marine stratocumulus clouds

Title Page			
Abstract	Introduction		
Conclusions	References		
Tables	Figures		
14	۶I		
• •			
Back	Close		
Back Full Scre	Close		
	Close		
	Close en / Esc		
Full Scre	Close en / Esc dly Version		



Randall, D. A., Coakley, J. A., Fairall, C. W., Kropfli, R. A., and Lenschow, D. H.: Outlook for research on subtropical marine stratiform clouds, B. Am. Meteorol. Soc., 65, 1290–1301, 1984.

Remer, L. A., Kaufman, Y. J., Tanré, D., et al.: The MODIS aerosol algorithm, products and validation, J. Atmos. Sci., 62, 947–973, 2005.

- Rosenfeld, D.: Suppression of rain and snow by urban and industrial air pollution, Science, 287, 1793–1796, 2000.
- Seinfeld, J. H. and Pandis, S. N.: Atmospheric chemistry and physics: From air pollution to climate change, John Wiley, Sons, Inc., New York, 1998.
- Sharon, T. M., Albrecht, B. A., Jonsson, H. H., Minnis, P., Khaiyer, M. M., Van Reken, T. M., Seinfeld, J., and Flagan, R.: Aerosol and cloud microphysical characteristics of rifts and gradients in maritime stratocumulus clouds, J. Atmos. Sci., 63, 983–997, 2006.
  - Schwartz, S. E., Harshvardham, and Benkovitz, C. M.: Influence of anthropogenic aerosol on cloud optical depth and albedo shown by satellite measurements and chemical transport modeling. Proc. Natl. Acad. Sci. USA. 99, 1784–1789, 2002.
  - Stohl, A. and Thomson, D. J.: A density correction for Lagrangian particle dispersion models, Bound.-Lay. Meteorol., 90, 155–167, 1999.
  - Stohl, A., Forster, C., Frank, A., Seibert, P., and Wotawa, G.: Technical note: The Lagrangian particle dispersion model FLEXPART version 6.2, Atmos. Chem. Phys., 5, 2461–2474, 2005, http://www.atmos-chem-phys.net/5/2461/2005/.
- Stohl, A., Berg, T., Burkhart, J. F., Fjáraa, A. M., Forster, C., Herber, A., Hov, Ø., Lunder, C., McMillan, W. W., Oltmans, S., Shiobara, M., Simpson, D., Solberg, S., Stebel, K., Ström, J., Tørseth, K., Treffeisen, R., Virkkunen, K., and Yttri, K. E.: Arctic smoke record high air pollution levels in the European Arctic due to agricultural fires in Eastern Europe in spring 2006, Atmos. Chem. Phys., 7, 511–534, 2007,
  - http://www.atmos-chem-phys.net/7/511/2007/.
  - Treffeisen, R., Tunved, P., Ström, J., Herber, A., Bareiss, J., Helbig, A., Stone, R. S., Hoyningen-Huene, W., Krejci, R., Stohl, A., and Neuber, R.: Arctic smoke - aerosol characteristics during a record smoke event in the European Arctic and its radiative impact, Atmos. Chem. Phys.,
- <sup>30</sup> 7, 3035–3053, 2007,

5

15

20

http://www.atmos-chem-phys.net/7/3035/2007/.

Twomey, S., and T. A. Wojciechowski: Observations of the geographical variation of cloud nuclei, J. Atmos. Sci., 26, 684–688, 1969.

9, 14529–14570, 2009

# Effect of biomass burning on marine stratocumulus clouds

Title Page			
Abstract	Introduction		
Conclusions	References		
Tables	Figures		
	►I		
•	•		
Back Close			
Full Screen / Esc			
Printer-friendly Version			
Printer-men			
Interactive	-		



- Twomey, S.: The influence of pollution on the short wave albedo of clouds, J. Atmos. Sci., 34, 1149–1152, 1977.
- Vogelezang, D. H. P. and Holtslag, A. A. M.: Evaluation and model impacts of alternative boundary-layer height formulations, Bound.-Lay. Meteorol., 81, 245–269, 1996.
- <sup>5</sup> Warneke, C., Bahreini, R., Brioude, J., et al.: Biomass burning in Siberia and Kazakhstan as an important source for haze over the Alaskan Arctic in April 2008, Geophys. Res. Lett., 36, L02813, doi:10.1029/2008GL036194, 2009.
  - Westerling, A. L., Hidalgo, H. G., Cayan, D. R., and Swetnam, T. W.: Warming and earlier spring increase Western U. S. forest wildfire activity, Science, 313, 940–943, doi:10.1126/science.1128834, 2006.
- Wiedinmyer, C., Quayle, B., Geron, C., Belote, A., McKenzie, D., Zhang, X., Oneill, S., and Wynne, K. K.: Estimating emissions from fires in North America for air quality modeling, Atmos. Env., 40, 3419–3432, doi:10.1016/j.atmosenv.2006.02.010, 2006.

10

Wilcox, E. M., Harshvardhan, and Platnick, S.: Estimate of the impact of absorbing aerosol

over cloud on the MODIS retrievals of cloud optical thickness and effective radius using two independent retrievals of liquid water path, J. Geophys. Res., 114, D05210, doi:10.1029/2008JD010589, 2009.

Wooster, M. J., Roberts, G., Perry, G. L. W., and Kaufman, Y. J.: Retrieval of biomass combustion rates and totals from fire radiative power observations: FRP derivation and calibration

relationships between biomass consumption and fire radiative energy release, J. Geophys. Res., 110, D24311, doi:10.1029/2005JD006318, 2005.

9, 14529–14570, 2009

#### Effect of biomass burning on marine stratocumulus clouds

Title Page			
Abstract	Introduction		
Conclusions	References		
Tables	Figures		
14	ÞI		
▲ ►			
Back	Close		
Back Full Scre			
	een / Esc		
Full Scre	en / Esc		



**Table 1.** Cloud fraction, cloud albedo differences and radiative impact due to the presence of biomass burning aerosols within a 500 km-wide band along the coast and further away from the coast using the continental tracer to subdivide the data, using high continental tracer only, and using the anthropogenic tracer.

	subdivisions using continental tracer	subdivisions using high continental tracer	subdivisions using anthropogenic tracer	
In a 500 km-wide band along the coast				
cloud fraction difference	+0.143	+0.153	+0.138	
cloud albedo difference	+0.038	+0.038	+0.032	
Radiative impact (%)	-7.45	-7.78	-6.92	
Further away from the coast				
cloud fraction difference	-0.023	-0.018	-0.038	
cloud albedo difference	-0.006	-0.005	-0.008	
Radiative impact (%)	+1.15	+0.78	+1.72	

# ACPD

9, 14529–14570, 2009

# Effect of biomass burning on marine stratocumulus clouds

Title Page				
Abstract	Introduction			
Conclusions	References			
Tables	Figures			
I	۶I			
•	•			
Back	Back Close			
Full Screen / Esc				
Printer-friendly Version				
Interactive Discussion				



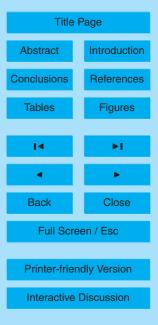
**Table 2.** Multivariate regression analysis of the influence of meteorological parameters and aerosols on cloud fraction and cloud albedo. The cloud parameter changes (first 2 columns) are calculated by applying a change from the 5th to 95th precentile of the parameters (rows) used in the multivariate regression (last 2 columns).

	Change in Cloud fraction $(\Delta f)$	Change in Cloud albedo ( $\Delta A$ )	Multivariate regression factors for <i>f</i>	Multivariate regression factors for A
continental tracer $(+10 \mu \text{g m}^{-3})$	+0.04	+0.082	+0.06	+0.23
anthropogenic tracer (+3µgm <sup>-3</sup> )	+0.03	+0.05	+0.07	+0.20
Surface tempera- ture (+4°C)	-0.42	-0.033	-48.0	-11.7
specific humidity (+2 g/kg)	+0.27	+0.025	+2.46	+0.67
boundary layer height (+100 m)	-0.02	-0.042	-0.17	-0.38
lower tropospheric stability (+5°C)	+0.44	+0.086	+2.57	+1.77

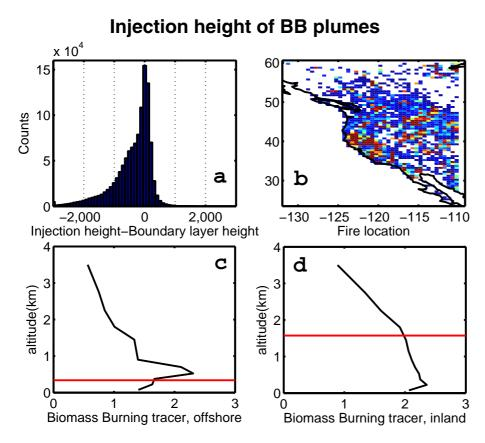
# **ACPD**

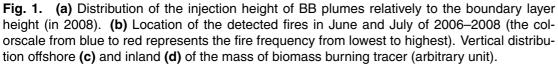
9, 14529–14570, 2009

# Effect of biomass burning on marine stratocumulus clouds









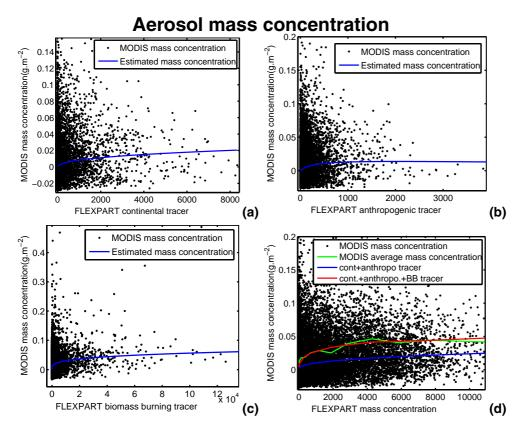


9, 14529–14570, 2009

Effect of biomass burning on marine stratocumulus clouds







**Fig. 2.** Relationships between MODIS total column aerosol mass concentration and total column mass of continental, anthropogenic and biomass burning tracers over the ocean. For each tracer, an aerosol mass concentration background is subtracted.

# 9, 14529–14570, 2009 Effect of biomass burning on marine stratocumulus clouds J. Brioude et al. Title Page Abstract Introduction Conclusions References Tables Figures

Close

**ACPD** 

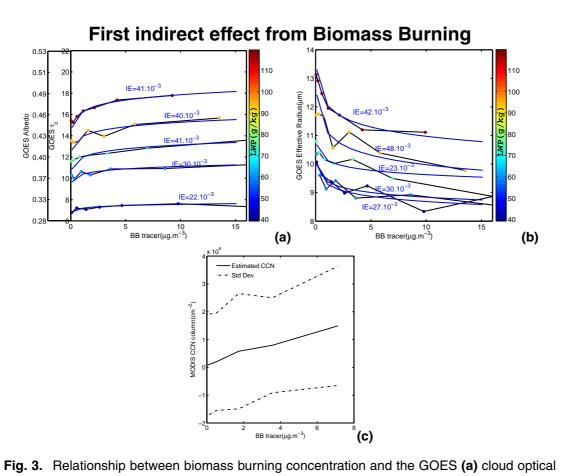


Full Screen / Esc

**Printer-friendly Version** 

Interactive Discussion

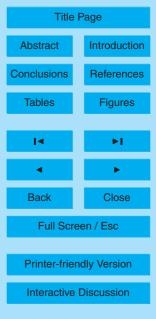
Back



9, 14529–14570, 2009

## Effect of biomass burning on marine stratocumulus clouds

J. Brioude et al.



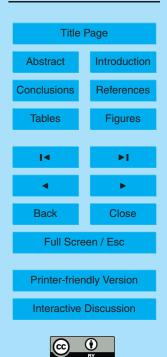


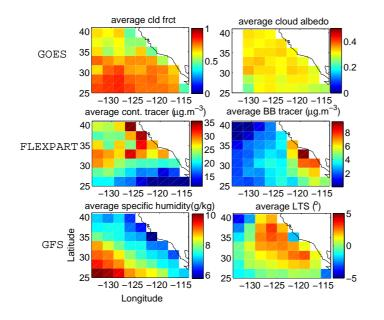
depth or cloud albedo and **(b)** Effective radius (GOES products) for different Liquid Water Path bins (color scale). The indirect effect index (IE) values of each distribution are shown. **(c)** Relationship between biomass burning concentration and CCN total column (MODIS product) over the ocean.

9, 14529–14570, 2009

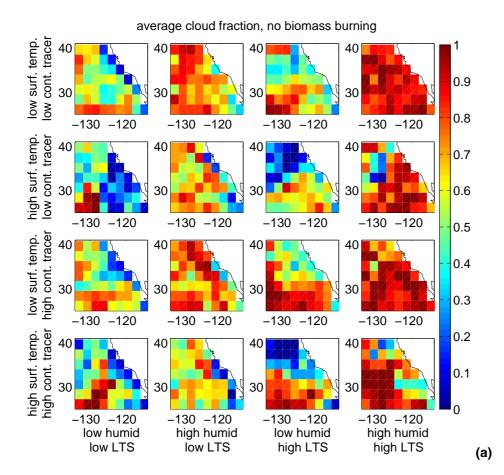
# Effect of biomass burning on marine stratocumulus clouds

J. Brioude et al.





**Fig. 4.** Average cloud fraction, cloud albedo, continental tracer, biomass burning tracer, specific humidity and Lower Tropospheric Stability (LTS) in June and July 2006, 2007 and 2008.

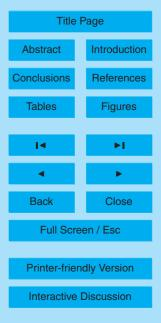


**Fig. 5.** Average cloud fraction calculated by dividing the data in intervals of LTS and specific humidity (columns), and surface temperature and continental tracer (rows). The average values are calculated when biomass burning tracer (a) is not and (b) is present. The numbers over the continent in (b) indicate the average variation in cloud fraction by subtracting panel (b) from (a).

# ACPD

9, 14529–14570, 2009

Effect of biomass burning on marine stratocumulus clouds





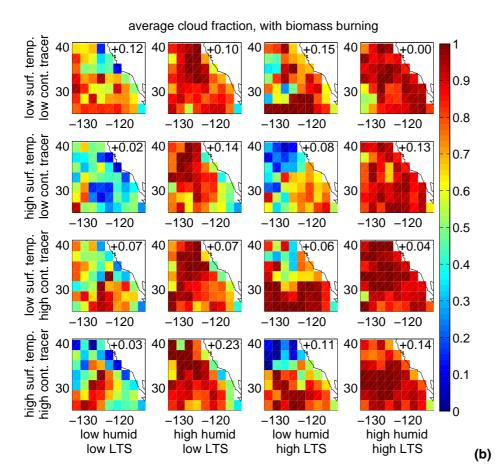
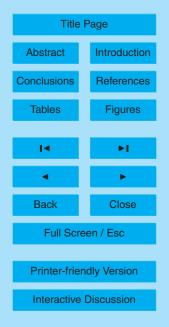


Fig. 5. Continued.

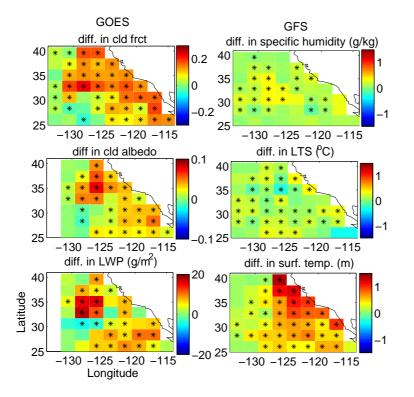
# ACPD

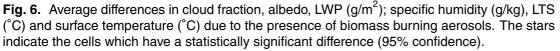
9, 14529–14570, 2009

Effect of biomass burning on marine stratocumulus clouds



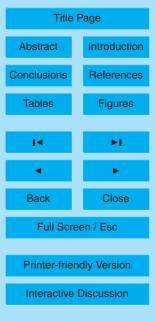






9, 14529–14570, 2009

# Effect of biomass burning on marine stratocumulus clouds





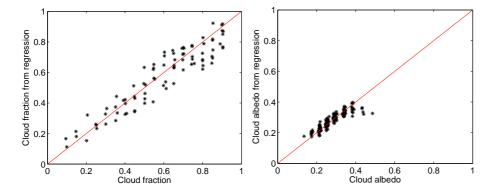


Fig. 7. Results of the multivariate regressions applied on cloud fraction and cloud albedo.

9, 14529–14570, 2009

# Effect of biomass burning on marine stratocumulus clouds

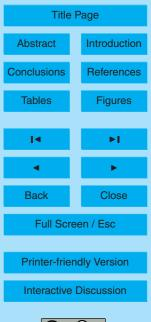




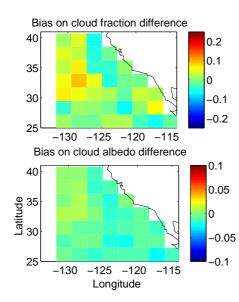
9, 14529–14570, 2009

Effect of biomass burning on marine stratocumulus clouds

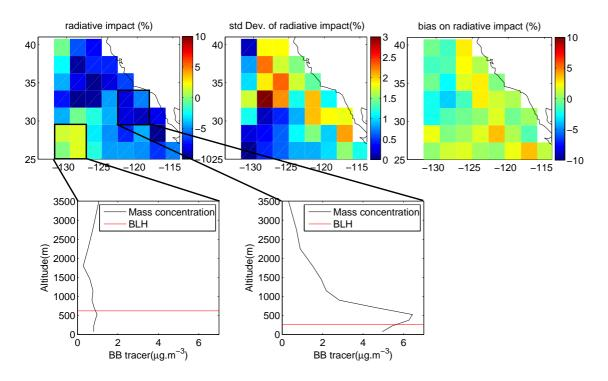
J. Brioude et al.







**Fig. 8.** Biases on cloud fraction and cloud albedo differences (see Fig. 6) due to meteorological parameters and aerosols.



9, 14529–14570, 2009

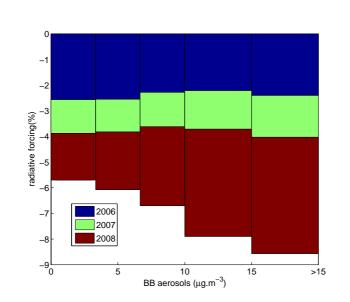
# Effect of biomass burning on marine stratocumulus clouds

J. Brioude et al.





**Fig. 9.** Average value, standard deviation and bias of the indirect radiative forcing due to biomass burning aerosol (negative values denote a cooling effect). The average vertical distributions of biomass burning tracer concentration in two different regions is also shown.



**Fig. 10.** Average values of the indirect radiative forcing due to biomass burning aerosols in a 500-km band along the coast of California based on 5 intervals of biomass burning tracer concentration in the 0–1 km altitude range, during 2006, 2007 and 2008.

